

#### Apache Leap Special Management Area

## **Apache Leap Special Management Area**



## **PUBLIC PLANNING WORKSHOP**

Superior High School Superior, Arizona

October 20, 2016



Apache Leap Special Management Area



# **Tonight's Agenda**

Time:	Activity:
5:00 - 5:30	Open House – view maps and info
5:30 - 6:00	Forest Service Presentation
6:00 - 6:30	Question & Answer Session
6:30 - 8:00	Interactive Planning Workshop



Apache Leap Special Management Area

# **A Few Reminders for Tonight's Gathering**

- We are <u>not</u> here to discuss the Resolution Copper Mining General Plan of Operations or the Land Exchange.
- We wish to foster an environment of mutual respect.
  Please listen patiently as others express themselves and contribute in ways you believe will be most helpful.
- Questions are welcome after the presentation!
  Please hold your questions until that time.



#### Apache Leap Special Management Area

## Welcome & Opening Remarks





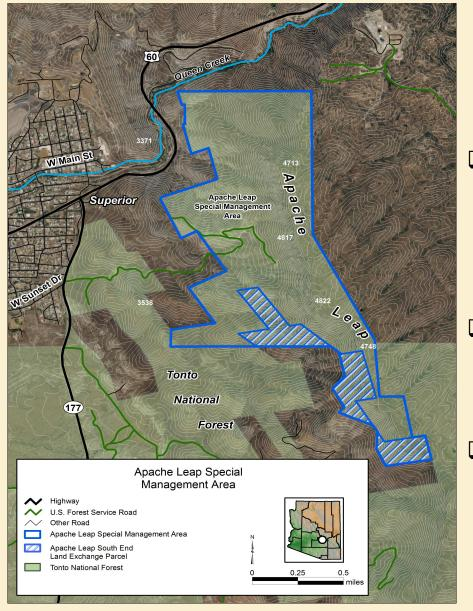
Apache Leap Special Management Area

# What are the Goals for this Public Workshop?

- Explain why the Forest Service is preparing a special area management plan
- Understand Congress' direction for the area
- □ Share information about Apache Leap:
  - How do you use and value the area?
- Gather your input for managing the area given the area's designated purpose



### **Apache Leap Special Management Area**



## What is the Apache Leap Special Management Area?


- An area designated by Congress -National Defense Authorization Act (NDAA) for Fiscal Year 2015
- Section 3003. "Southeast Arizona Land Exchange and Conservation"
- Total Area: 807 acres:
  Tonto National Forest = 697 acres
  Resolution Copper = 110 acres



### Apache Leap Special Management Area

## **Primary Purpose(s)**

- To preserve the natural character of Apache Leap
- To allow for traditional uses of the area by Native American people
- To protect and conserve the cultural and archeological resources of the area





### Apache Leap Special Management Area

## **Authorized Activities**

- Installation of seismic monitoring equipment on the surface and subsurface to protect the resources located within ALSMA
- Installation of fences, signs, or other measures necessary to protect the health and safety of the public
- Operation of an underground tunnel and associated workings, as described in Resolution Copper's General Plan of Operations, subject to any terms and conditions the Secretary of Agriculture may reasonably require



### Apache Leap Special Management Area

## **Other Considerations**

## Include additional measures necessary to:

Protect the cultural, archeological, or historical resources of Apache Leap

## Provide access for recreation



View looking west from eastern boundary of Apache Leap SMA



### Apache Leap Special Management Area



# **Project Timeline**

	Major Milestones	Time Period
-	Consult with affected Indian tribes, the Town of Superior, interested members of the public, and Resolution Copper for input on plan development	September – December 2016
	Prepare Management Plan	Jan – March 2017
	Public Comment Period on Management Plan	March – April 2017
	Conduct Environmental Assessment	March – June 2017
	Environmental Assessment Objection Period	July – Nov 2017
	Issue Decision Notice	December 2017



#### Apache Leap Special Management Area

## What to Expect in a Management Plan


Plan Component	Purpose
Desired Conditions	Describe how the plan area should look in the future
Objectives	Statement of the desired rate of progress toward a desired condition(s)
Standards/ Guidelines	Constraints on project and activity decision-making to help achieve desired conditions, avoid or mitigate undesirable effects, or to meet applicable legal requirements
Land Suitability	Areas identified as suitable/not suitable for certain uses or activities based on desired conditions
Мар	Identification of area boundaries



### Apache Leap Special Management Area


## A Plan for Apache Leap should...

- Provide strategic vision (from 30,000 ft. perspective)
- Identify the management focus how the agency intends to achieve the area purposes & desired conditions
- Establish a framework of suitable uses and activities in harmony with the area's purpose(s)
- Guide future project and activity decision making for the area





### Apache Leap Special Management Area



# **Current Uses & Features**

- □ Climbing, hiking, mountain biking
- Vegetation & raptor monitoring
- Livestock grazing, hunting
- **D** Power transmission corridor
- Extremely rugged terrain
- Limited access points available on east & west sides, outside of the SMA boundary



#### Apache Leap Special Management Area

# **Question & Answer Session**







### Apache Leap Special Management Area

## **Workshop Questions**

- Do you currently use the Apache Leap area? If so, how?
- What is important to you about how this area is managed to protect natural & cultural resources?
- What are some ways that access for recreation and other activities can be considered while protecting the natural & cultural resources of the area?
- Imagine that you are visiting this area 25-30 years from now. Describe your desired experience.



Apache Leap Special Management Area

# How to Stay Involved

- Visit the project website: www.ApacheLeapSMA.us
- □ Send written input to the Tonto National Forest:

Apache Leap SMA P.O. Box 34468 Phoenix, AZ 85067-4468

(Written input is most useful if received by November 21, 2016)

□ Participate in future opportunities in early 2017:

- draft management plan
- environmental assessment